



Work Area: SMM	
Work Type: I&M	
Originator Company: GEOCISA	

C435 Farringdon Main Station

-

Reason for Issue:

For acceptance

Monitoring Close-Out Report:

Automated Total Station ATS15 and 3D Targets read by ATS15.

CRL Document Number: C435-BFK-C2-RGN-M123-51620

Supplier Document Number: N/A Contract MDL reference C14.022

Checked by:

Approved by:

1. Contractor Document Submittal History:

Prepared by:

Date:

12-04-2016

Revision:

1.0

2.0	17-05-2016			Fo	acceptance	
30	13-06-2016			For	acceptance	
	older Review Red			submission: For no object For information		
transm		lewed by the following individuals also have stated Role:	purpose.		nce and is acc	eptable for
Sign:		Role:	Name:	Date:		
	by Stakeholder		Name:	Date: _		
b. Review	by Stakeholder		Name	Date: Date:	Date	Acceptance
b. Review	by Stakeholder	(if required):				Acceptance
b. Review	by Stakeholder	(if required):				Acceptance
b. Review	by Stakeholder	(if required):				Acceptance

Document uncontrolled once printed. All controlled documents are saved on the CRL Document System

CRLRESTRICTED



Contents

A.	INTR	RODU	CTION		3
В.	INST	RUM	ENTS		3
	3.1 3.2		RIPTION OF THE INSTRUMENTS TION OF THE INSTRUMENTS	*	3 4
C.	MOV	VEME	NTS		4
C	C.1 C.1.		EMENTS RESULTING FROM CONSTRUCTION ACTIVITIES Relevant Crossrail (BFK) Works		4
	C.1.	.2	Resulting Movements		5
C	C.2 C.3 C.4	Signi	SER BREACHES FICANT ISSUES WITH THE INSTRUMENTATION UAL RISKS		6 6 6
D.	CON	ICLUS	ONS		6

APPENDIX A: DRAWINGS.

APPENDIX B: GRAPHS.

APPENDIX C: GLOSSARY.



A. INTRODUCTION

In line with the C122 – M&W Specification KX10 – Instrumentation & Monitoring C122-OVE-Z4-RSP-CR001-00007, this Close-Out Report aims to address the following points in relation to the instrumentation defined in Section 2.

- Identify movements observed by the relevant instruments;
- Relate these movements to construction activities, where applicable;
- Identify trigger breaches that may have occurred;
- Demonstrate that the rate of change of the data is either in line with the required rate or such that residual risks are minimal;
- Identify any such residual risks should there be considered to be any.

Based on the above points, this close out reports will provide justification for the decommissioning of the instruments.

B. INSTRUMENTS

B.1 Description of the Instruments

This Close-Out Report relates the prisms read by ATS15. See Table 1 below with the details of the prisms read by ATS15

Sensor	Location	Easting (m)	Northing (m)	Elevation (mATD)
C435-RP01501	The Smokery	82084.2339	36538.6026	125.2862
C435-RP01502	The Smokery	82084.356	36538.4474	119.2646
C435-RP01503	85 Cowcross St	82086.1996	36541.0234	120.0171
C435-RP01504	85 Cowcross St	82086.1017	36541.03	125.9133
C435-RP01505	85 Cowcross St	82080.478	36541.7651	128.3697
C435-RP01506	85 Cowcross St	82080.4296	36541.793	119.9943
C435-RP01508	85 Cowcross St	82090.8325	36540.4151	119.7896
C435-RP01510	79-83 Charterhouse St	82097.7883	36507.7616	130.0585
C435-RP01511	1 Greenhill's Rent	82099.6793	36537.2559	125.4548
C435-RP01512	The Smokery	82084.0111	36535.7926	125.3091
C435-RP01513	The Smokery	82085.5506	36535.1604	126.1912
C435-RP01514	The Smokery	82087.1356	36532.8428	126.1978
C435-RP01515	The Smokery	82086.5531	36531.7579	125.3655
C435-RP01516	79-83 Charterhouse St	82104.5461	36507.3681	130.1916
C435-RP01518	85 Cowcross St	82093.6329	36540.2426	127.1373
C435-RP01519	The Smokery	82084.3596	36538.1964	125.305
C435-RP01520	85 Cowcross St	82094.1764	36538.1875	125.481

Table 1: Details of the prisms read by ATS15



Installation and as-built-details are available in the following documents:

Drawings:

C435-BFK-C2-DWG-M123-50045. 3D Targets Installed for Farringdon Station.

Installation Reports:

- C435-BFK-C2-RGN-M123-50070. Installation Report of 3D Targets read by ATS15.
- C435-BFK-C2-RGN-M123-50016. Installation Report of ATS15.

B.2 Location of the Instruments

Prisms associated with ATS15 are located on the plan below highlight in yellow. The location of ATS15 highlight in blue.



Figure 1 – Plan showing the Location of the prisms read by ATS15 and ATS15.

C. MOVEMENTS

C.1 Movements Resulting from Construction Activities

C.1.1 Relevant Crossrail (BFK) Works

The construction activities affecting these instruments are outlined in the table below:

Activity	Start Date	End Date
WB TBM	29-09-2013	30-09-2013
ЕВ ТВМ	12-01-2014	15-01-2014
PTW	22-06-2014	30-07-2014
PTE	01-07-2014	28-08-2014
CP4	17-09-2014	23-10-2014

Table 2 - Construction Activities associated with prisms read by ATS15.



C.1.2 Resulting Movements

To analyse the results for the prisms buildings will be assessed at individually:

- 1 Greenhill's Rent
- 79-83 Charterhouse St
- 79-85 Cowcross St
- The Smokery

1 Greenhill's Rent.

The monitoring data for the prisms located at this building are shown in Appendix B.

- Between 25-07-2014 and 04-08-2014 PTE enlargement works caused 22mm maximum of settlement.
- From 17-09-2014 to 21-07-2014 CP4 works caused 3-4mm of settlement maximum.
- Maximum Longitudinal movement +16mm
- Maximum Transversal movement +8mm

• 79-83 Charterhouse St.

The monitoring data for the prisms located at this building are shown in Appendix B.

- From 28-09-2013 to 30-09-2013 WB TBM caused 5-6mm maximum of settlement.
- Residual settlement caused 2mm of settlement.
- In January 2014 compensation grouting episode caused 4mm of heave.
- Concurrent grouting on 4th July 2014 caused 4mm of heave.
- Between 06-07-2014 and 20-07-2014 PTW enlargement caused 8mm of settlement.
- Maximum Longitudinal movement -4mm
- Maximum Transversal movement +18mm

• 79-85 Cowcross St

The monitoring data for the prisms located at this building are shown in Appendix B.

- From 13-01-2014 to 14-01-2014 EB TBM caused 2-3mm maximum of settlement.
- Between 21-07-2014 to 03-08-2014 PTE construction caused 22mm of settlement.
- Residual settlement after PTE works caused 4mm of settlement.
- Maximum Longitudinal movement +16mm
- Maximum Transversal movement +12mm

The Smokery

The monitoring data for the prisms located at this building are shown in Appendix B.

- From 12-01-2014 to 15-01-2014 EB TBM caused 2-3mm maximum of settlement.
- Residual settlement caused 2mm of settlement.
- Between 13-07-2014 and 01-08-2014 PTE works caused 22-24mm maximum of settlement.
- No movements during CP4 construction.
- Maximum Longitudinal movement +12mm
- Maximum Transversal movement +14mm



C.2 Trigger Breaches

The Instrumentation and Monitoring Plan: Farringdon Station Ground Movement and Asset Protection C122-OVE-C2-RGN-M123-50013 outlines the triggers associated with the works. The triggers breached are showed in the following table.

				LAST	TRIGGER LEVEL		
MONITORING GROUP (Location)	POINT ID	TYPE	DIRECTION	DATE OF LAST READING	READING VALUE (mm)	WORST HISTORICAL STATUS	CURRENT STATUS
	C435-RP01501	AUTOMATIC RP	Settlement	21/07/2015 16:00	-29.4	Amber	Green
	C435-RP01502	AUTOMATIC RP	Settlement	21/07/2015 16:00	-29.6	Amber	Green
	C435-RP01512	AUTOMATIC RP	Settlement	21/07/2015 16:00	-26.6	Green	Green
The Smokery	C435-RP01513	AUTOMATIC RP	Settlement	21/07/2015 16:00	-25.7	Green	Green
	C435-RP01514	AUTOMATIC RP	Settlement	21/07/2015 16:00	-23.6	Green	Clear
	C435-RP01515	AUTOMATIC RP	Settlement	21/07/2015 16:00	-22.6	Green	Clear
	C435-RP01519	AUTOMATIC RP	Settlement	21/07/2015 16:00	-29.1	Amber	Amber
1 Greenhill's Rent	C435-RP01511	AUTOMATIC RP	Settlement	21/07/2015 16:00	-31.2	Amber	Amber
79-83 Charterhouse St	C435-RP01510	AUTOMATIC RP	Settlement	21/07/2015 16:00	-25.7	Default Alert	Default Alert
79-83 Charterhouse St	C435-RP01516	AUTOMATIC RP	Settlement	21/07/2015 16:00	-27.3	Green	Green
	C435-RP01503	AUTOMATIC RP	Settlement	21/07/2015 16:00	-30.8	Amber	Amber
	C435-RP01504	AUTOMATIC RP	Settlement	21/07/2015 16:00	-29.2	Amber	Green
	C435-RP01505	AUTOMATIC RP	Settlement	21/07/2015 16:00	-28.6	Amber	Amber
85 Cowcross St	C435-RP01506	AUTOMATIC RP	Settlement	21/07/2015 16:00	-27.3	Green	Green
	C435-RP01508	AUTOMATIC RP	Settlement	21/07/2015 16:00	-29.4	Amber	Green
	C435-RP01518	AUTOMATIC RP	Settlement	21/07/2015 16:00	-31.2	Amber	Amber
	C435-RP01520	AUTOMATIC RP	Settlement	21/07/2015 16:00	-33.4	Amber	Amber

Table 3 – Triggers breached by the prisms read by ATS15.

C.3 Significant Issues with the Instrumentation

No issues with these devices.

C.4 Residual Risks

The rate of settlement for all instrumentation within this report has been analysed and in all cases the rate is less than 2mm/year

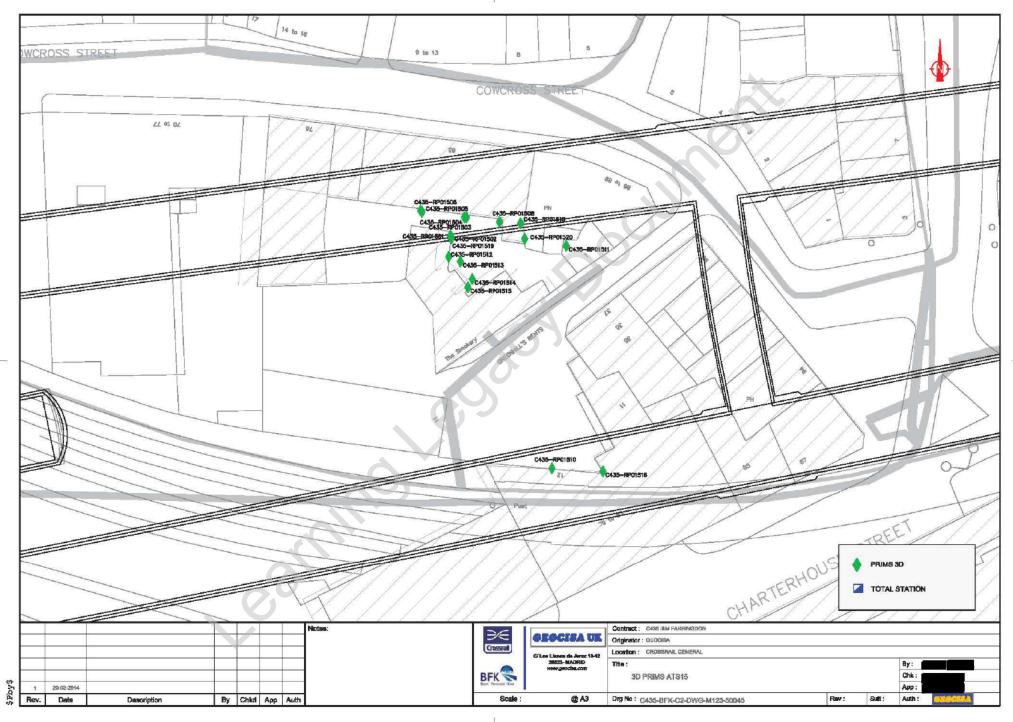
D. CONCLUSIONS

Monitoring stable. No residual risks remain. Long term monitoring to be completed by Crossrail.



APPENDIX A: DRAWINGS







APPENDIX B: GRAPHS





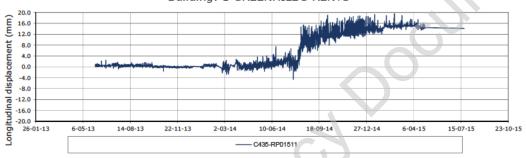




REPORT Automatic Prisms
AREA Farringdon Station
DEVICE 3D Target



Building: 1 GREENHILL'S RENTS



Building: 1 GREENHILL'S RENTS



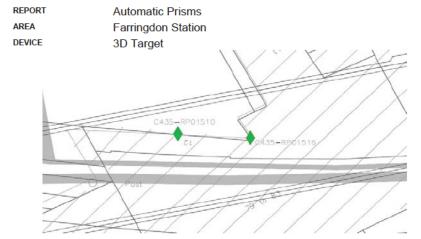


REMARKS			

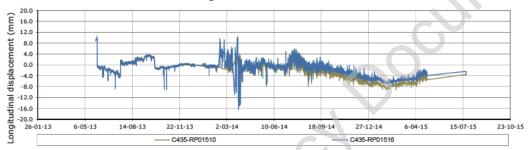




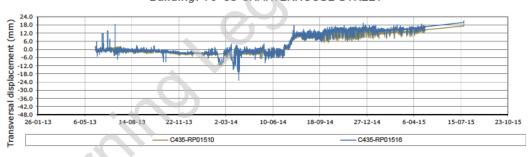




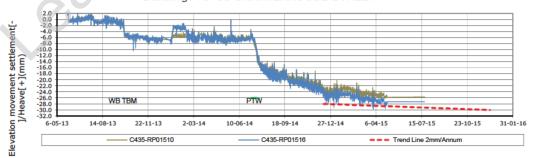
Building: 79-83 CHARTERHOUSE STREET



Building: 79-83 CHARTERHOUSE STREET

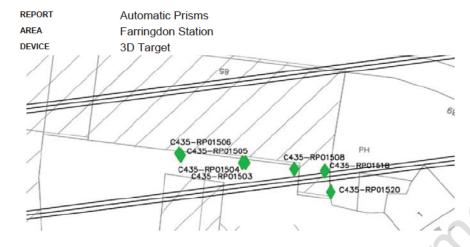


Building: 79-83 CHARTERHOUSE STREET

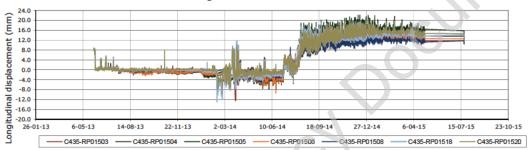


REMARKS		
		ŀ

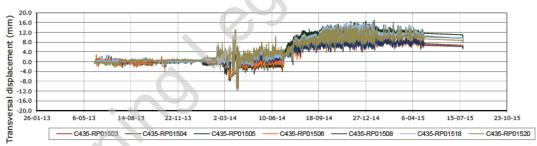


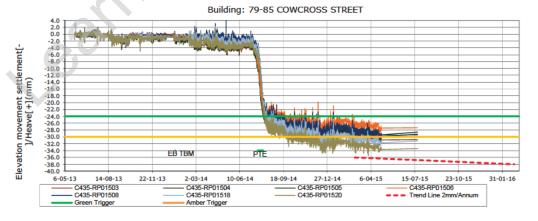


Building: 79-85 COWCROSS STREET



Building: 79-85 COWCROSS STREET



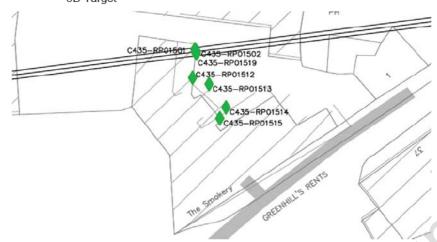


REMARKS	

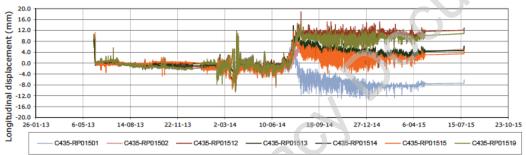


GEOCISA UK

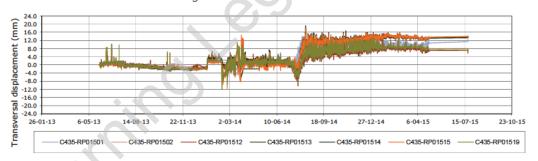
REPORT Automatic Prisms
AREA Farringdon Station
DEVICE 3D Target



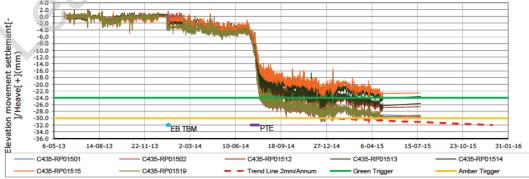
Building: THE SMOKERY-ATS15



Building: THE SMOKERY-ATS15



Building: THE SMOKERY-ATS15



DEMADIZE	
KEMIAKKS	



APPENDIX C: GLOSSARY

ATS Automatic Total Station. Eastern Ticket Hall. **ETH** WB Westbound. **TBM** Tunnel Boring Machine. EΒ Eastbound. **PTW** Platform Tunnel West PTE Platform Tunnel East CP Cross passages. Concourse Hall. CH VA Ventilation Adit STE Stub Tunnel East Running Tunnel East. RTE **Escalator Shaft** ES