



Work Area: SMM	
Work Type: I&M	
Originator Company: GEOCISA UK	

# C435 Farringdon Main Station

CRL Le	ad reviewer:	
CRL Re	eviewer:	
ONL NO	viewei.	

Reason for Issue:

For acceptance

# Monitoring Close-Out Report:

# Automated Total Station ATS 22 and 3D Targets read by ATS 22.

CRL Document Number: C435-BFK-C2-RGN-M123-51633

Supplier Document Number: N/A
Contract MDL reference C13.012

Checked by:

Approved by:

#### 1. Contractor Document Submittal History:

Prepared by:

Date:

15-01-2015

Revision:

1.0

2.0 22-02-2	2016			For	acceptance	
Stakeholder Rev Stakeholder subm This document has transmission to the Sign: Sign:	ission required: been reviewed above stakehol	LU   NR   DLR   by the following in	Continuity of the coordination, compliance, i	Date:	· 📋	eptable for
b. Review by Stake	holder (if re	quired):	*	3		Acceptance
Stakeholder Organis	ation	Job Title	Name	Signature	Date	Acceptance
0						
			compliance with their contractual ob ds or materials developed or selecte			
Acceptance by Cr	ossrail:	09/03/2016	eer			1011



# Close-Out Report – Automated Total Station ATS 22 and 3D Targets read by ATS 22

GEOCISA UK

# C435-BFK-C2-RGN-M123-51633

#### **Contents**

A.	INTE	RODUCTION	3
В.	INST	RUMENTS	3
E	B.1	DESCRIPTION OF THE INSTRUMENTS	3
E	<b>B.2</b>	LOCATION OF THE INSTRUMENTS	4
C.	MΟ\	VEMENTS	4
(	C.1 C.1	Movements Resulting from Construction Activities .1 Relevant Crossrail (BFK) Works	4 4
	C.1	.2 Resulting Movements	5
(	C.2	TRIGGER BREACHES	5
(	C.3	SIGNIFICANT ISSUES WITH THE INSTRUMENTATION	7
(	C.4	RESIDUAL RISKS	7
D.	CON	ICHISIONS	7

APPENDIX A: DRAWINGS
APPENDIX B: GRAPHS.



#### C435-BFK-C2-RGN-M123-51633

# A. INTRODUCTION

In line with the C122 – M&W Specification KX10 – Instrumentation & Monitoring C122-OVE-Z4-RSP-CR001-00007, this close out report aims to address the following points in relation to the instrumentation defined in Section B.

- Identify movements observed by the relevant instruments;
- Relate these movements to construction activities, where applicable.
- Identify trigger breaches that may have occurred.
- Demonstrate that the rate of change of the data is either in line with the required rate or such that residual risks are minimal.
- Identify any such residual risks should there be considered to be any.
- Based on the above points, this close out reports will provide justification for the decommissioning of the instruments.

#### **B. INSTRUMENTS**

# **B.1** Description of the Instruments

This Close-Out Report relates the Smithfield East Market corridor, consisting of 3D Targets read by ATS 22 and 1No. Automated Total Station (ATS 22) located at Gate 8, Smithfield Market, Grand Avenue. See table 1 below with details.

ATS 22 CODE	LOCATION		COORD	INATES
ATS 22 CODE	LOCATION		X (m)	Y (m)
C435-AT00022	Gate 8, The Smithfield Market, Grand Avenue	823	191.3353	36471.1403

PRISM CODE	LOCATION	COORDINATES		
		X (m)	Y (m)	
C435-RP02209	EAST MARKET - CORRIDOR	82260.6752	36513.2993	
C435-RP02210	EAST MARKET - CORRIDOR	82255.9059	36510.8785	
C435-RP02211	EAST MARKET - CORRIDOR	82248.7029	36507.9447	
C435-RP02212	EAST MARKET - CORRIDOR	82241.7532	36503.6889	
C435-RP02213	EAST MARKET - CORRIDOR	82240.8359	36503.6787	
C435-RP02214	EAST MARKET - CORRIDOR	82257.0705	36511.94	
C435-RP02217	EAST MARKET - CORRIDOR	82244.9899	36497.3762	
C435-RP02218	EAST MARKET - CORRIDOR	82249.7143	36499.7318	

Table 1: Details 3D Targets read by ATS 22 and ATS 22.

At the moment, this area monitored by these prisms should be in a Long Term basis with readings every three months, but per C435-PMI-00549 Long Term has being ceased in this area, being the last measure carried out for these devices on 13/12/2015.

These prisms read by ATS 22 and the ATS 22 itself are shown in the following documents:



#### C435-BFK-C2-RGN-M123-51633

#### **Drawings:**

- C122-OVE-C2-DDA-CR001\_Z-31531: Asset Protection I&M Ground Surface and In-Ground Farringdon Station C435
- C122-OVE-C2-DDA-CR001\_Z-31532: Asset Protection I&M Buildings Farringdon Station C435

#### Installation Reports:

- C435-BFK-C2-RGN-M123-50021 Installation Report: Automated Total Station Installation at Gate 8, Smithfield Market, Grand Avenue (ATS 22)
- C435-BFK-C2-RGN-M123-50067 Installation Report of 3D Targets read by ATS 22

# **B.2** Location of the Instruments

As you can see from the Figure 1 below, the instruments described in Section B.1 are located at Smithfield East Market. A drawing showing the location of these devices can be found in the Appendix A.

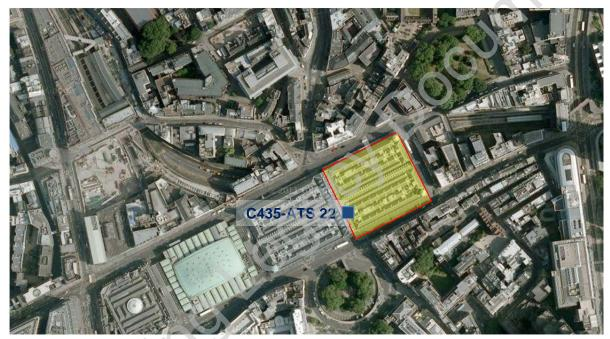


Figure 1 – Map showing the Location of ATS 22 and 3D Targets read by ATS 22.

# C. MOVEMENTS

# C.1 Movements Resulting from Construction Activities

# C.1.1 Relevant Crossrail (BFK) Works

The construction activities associated with these instruments are related to Crossrail tunnelling works. In all cases, these comprise of the passage of a TBMs (C300) and a platform tunnel enlargement.

ACTIVITY	START DATE	END DATE
Moorgate Spur Shaft No. 1 TAM Installation	08/07/2013	20/08/2013
Moorgate Spur Shaft No. 1 Pre-Treatment works	19/08/2013	15/09/2013
Moorgate Spur Shaft No. 2 TAM Installation	01/05/2013	16/07/2013
Moorgate Spur Shaft No. 2 Pre-Treatment works	29/07/2013	02/09/2013
WB TBM passage	30/09/2013	07/10/2013
SCL-PTW enlargement	24/07/2014	06/10/2014



# Close-Out Report – Automated Total Station ATS 22 and 3D Targets read by ATS 22

GEOCISA UK

#### C435-BFK-C2-RGN-M123-51633

EB TBM passage	16/01/2014	23/01/2014
SCL-PTE enlargement	17/08/2014	18/01/2015
SCL-RTE2	18/10/2014	11/11/2014
SCL-CP6	12/11/2104	22/11/2014
SCL-CP7	23/02/2015	26/02/2015
SCL-CH2E	15/01/2015	05/03/2015
SCL-CH2 Phase2	15/05/2015	28/05/2015
SCL-ES2	04/06/2015	21/09/2015
ETH-Excavation works	26/04/2013	29/08/2014

#### C.1.2 Resulting Movements

Smithfield East Market Corridor:

The monitoring data for these prisms is presented in Appendix B.

This Smithfield East Market building where the prisms are installed was affected by WB and EB TBMs, SCL PTE and PTW enlargements, RTE2, CP6, CP7, CH2E, CH2 Phase2 and ES2 tunnels. Also, this building has been affected by Compensation Grouting works carried out from Moorgate Spur Shafts No.1 and No.2 and ETH both Trapezoidal and 2 Storey Basement shafts excavation works.

During the WB TBM passage, the movement recorded by these devices was about 7mm settlement, increasing around 4mm more because of the EB TBM passage.

During the PTW stage, a settlement of 4mm was captured by these 3D Targets.

When this building was affected by RTE2 excavation works, the settlement measured by these sensors was of 4mm.

The CH2 passage caused until 5-6mm of settlement in the area.

In the last instance, this building was affected by ES2 Excavation works, recording around 6mm settlement until September 2015. From this date onwards, the area shows stable conditions, being the rate for the settlement less than 2mm per year.

No significant movement was recorded during SCL PTE, CP6, CP7 passage or ETH excavation works in this building.

About Compensation Grouting works, until 12mm heave was captured during Moorgate Spur Shaft No.1 TAM Installation and 4mm heave when the Pre-Treatment works were carried out from Moorgate Spur Shaft No.2. Additional 4mm heave was achieved before the EB TBM passage and 5mm before the SCL PTW enlargement.

# C.2 Trigger Breaches

The Instrumentation and Monitoring Plan: Farringdon Station Ground Movement and Asset Protection C122-OVE-C2-RGN-M123-50013 outlines the triggers associated with the works.

In this case, part of the building is in Moorgate Spur Shafts No.1 and No.2. ZOI, so the trigger values associated to this building are:

DEFAULT ALERT (in any direction): 10mm

No triggers have been defined for the Automated Total Stations (ATS).

#### C435-BFK-C2-RGN-M123-51633

	POINT ID	TYPE	DIRECTION	DATE OF LAST READING	LAST READING VALUE (mm)	TRIGGER WORST HISTORICAL STATUS	CURRENT STATUS
EAST MARKET - CORRIDOR	C435-RP02209 C435-RP02210	AUTOMATIC RP AUTOMATIC RP	Settlement Settlement	13/12/2015 12:00 13/12/2015 12:00	-6.1 -4.8	Clear Clear	Clear Clear
	C435-RP02210	AUTOMATIC RP	Settlement	13/12/2015 12:00	-2.5	Clear	Clear
	C435-RP02212	AUTOMATIC RP	Settlement	13/12/2015 12:00	-0.6	Default Alert	Clear
	C435-RP02213	AUTOMATIC RP	Settlement	13/12/2015 12:00	0	Default Alert	Clear
	C435-RP02214 C435-RP02217	AUTOMATIC RP AUTOMATIC RP	Settlement Settlement	13/12/2015 12:00 13/12/2015 12:00	-5.4 3.2	Clear Default Alert	Clear Clear
	C435-RP02217	AUTOMATIC RP	Settlement	13/12/2015 12:00	0.4	Default Alert  Default Alert	Clear
	C435-RP02209	AUTOMATIC RP	Transversal	13/12/2015 12:00	0.2	Clear	Clear
	C435-RP02210 C435-RP02211	AUTOMATIC RP AUTOMATIC RP	Transversal Transversal	13/12/2015 12:00 13/12/2015 12:00	-1.2 0.5	Clear Clear	Clear
	C435-RP02212	AUTOMATIC RP	Transversal	13/12/2015 12:00	-2.3	Clear	Clear
	C435-RP02213	AUTOMATIC RP	Transversal	13/12/2015 12:00	-1.1	Clear	Clear
	C435-RP02214 C435-RP02217	AUTOMATIC RP AUTOMATIC RP	Transversal Transversal	13/12/2015 12:00 13/12/2015 12:00	0 1.5	Clear Clear	Clear Clear
	C435-RP02217 C435-RP02218	AUTOMATIC RP	Transversal	13/12/2015 12:00	0.8	Clear	Clear
	C435-RP02209	AUTOMATIC RP	Longitudinal	13/12/2015 12:00	5.6	Clear	Clear
	C435-RP02210	AUTOMATIC RP	Longitudinal	13/12/2015 12:00	4.7	Clear	Clear
	C435-RP02211 C435-RP02212	AUTOMATIC RP AUTOMATIC RP	Longitudinal Longitudinal	13/12/2015 12:00 13/12/2015 12:00	5.2 6.5	Clear Clear	Clear
	C435-RP02212	AUTOMATIC RP	Longitudinal	13/12/2015 12:00	4.1	Clear	Clear
	C435-RP02214	AUTOMATIC RP	Longitudinal	13/12/2015 12:00	2.8	Clear	Clear
	C435-RP02217	AUTOMATIC RP	Longitudinal	13/12/2015 12:00	2.4	Clear	Clear
	C435-RP02218	AUTOMATIC RP	Longitudinal	13/12/2015 12:00	3.1	Clear	Clear
		603					
e strain	a V						



### Close-Out Report – Automated Total Station ATS 22 and 3D Targets read by ATS 22

GEOCISA UK

#### C435-BFK-C2-RGN-M123-51633

# C.3 Significant issues with the Instrumentation

3D Target C435-RP02215 was never installed, it always was the same device than C435-RP02212. For that reason it was removed from the database and not included in the Installation Report of 3D Targets read by ATS 22 C435-BFK-C2-RGN-M123-50067.

#### C.4 Residual Risks

The rates of residual settlement for these 3D Targets have been determined and in all cases these rates are less than 2mm/year.

# **D. CONCLUSIONS**

Following the TBMs passages, SCL and ETH excavation works, as well as the Compensation Grouting works undertaken in this area, the maximum movement recorded by these 3D Targets read by ATS22 has been a settlement of 8mm.

On the other hand, the maximum horizontal movement in longitudinal and transversal directions has being of +6mm and +2mm for these 3D Targets, having been potentially affected by the temperature fluctuation recorded from the ATS 22 along these years, especially in transversal direction.

After the works, all devices do not show any significant movement, therefore these devices are considered stabilized.

At the moment, this area monitored by these prisms should be in a Long Term basis with readings every three months, but per C435-PMI-00549 Long Term has being ceased in this area, being the last measure carried out for these devices on 13/12/2015.

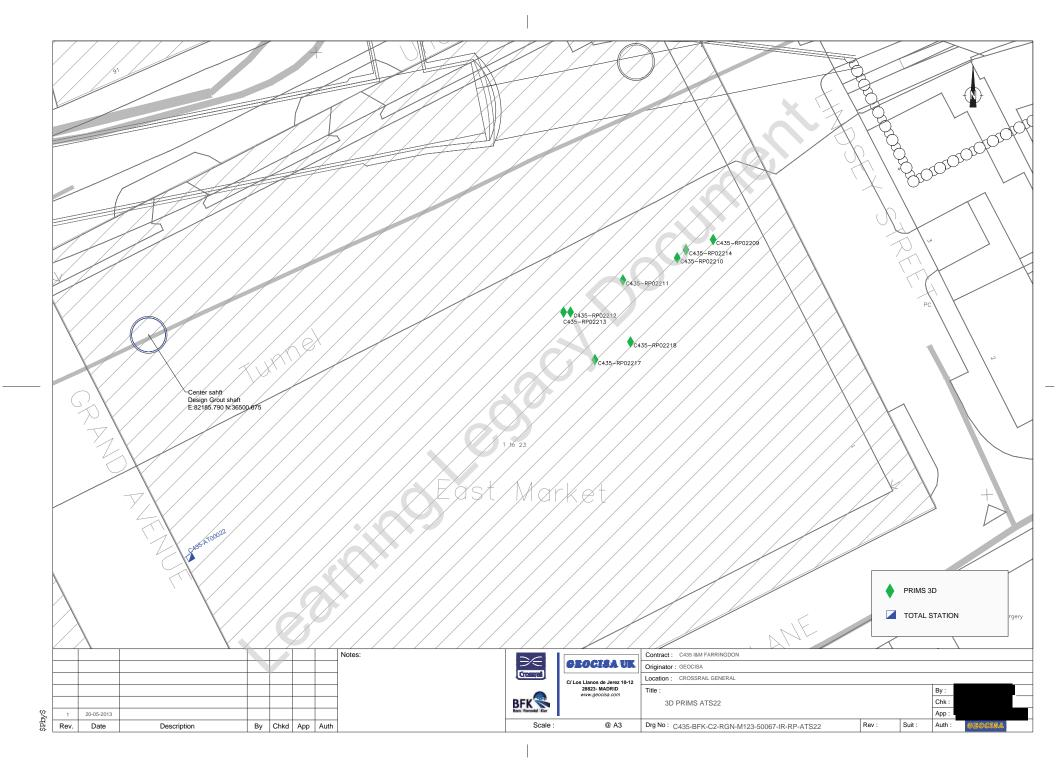
GEOCISA UK

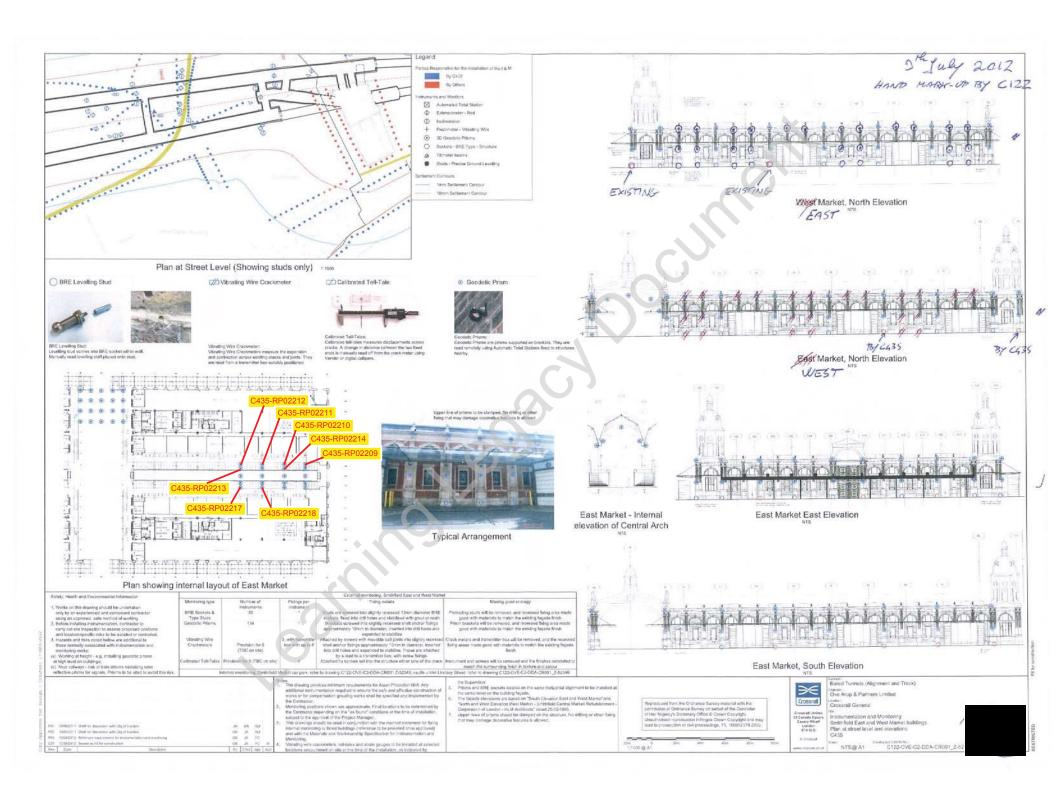
C435-BFK-C2-RGN-M123-51633





Appendix A: Drawing / Photomontage









Appendix B: Graphs

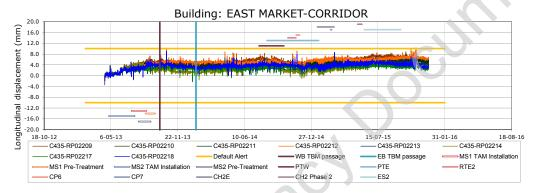




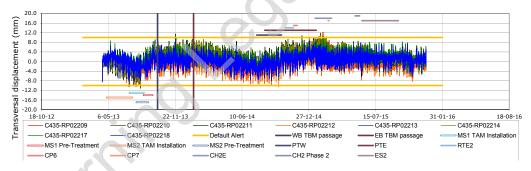
#### **GEOCISA UK**

REPORT Automatic Prisms
AREA Farringdon Station
DEVICE 3D Target

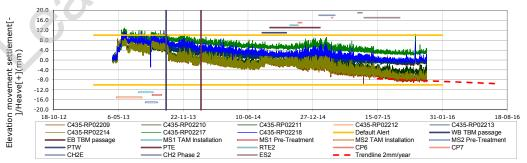




### Building: EAST MARKET-CORRIDOR



#### Building: EAST MARKET-CORRIDOR



REMARKS: