$\gg$
Crossral



CRL RESTRICTED

MM Vork Type:		C435	CRL Lea	d reviewer:		
	CRLR				s	
&M Priginator Company: GEOCISA	Farringdon Main Station					
	Monitorin	g Close-Out	Report:			
	n-ground	Monitoring S	Section F			
CRI Doc	ument Numb	er: C435-BEK-C	2-RGN-M123-516	56		
		Document Number				
		t MDL reference C13				
	Contrac			$\Theta^{*}$		
Contractor Document Su	ubmittal History:		7			
Revision: Date:	Prepared by:	Checked by: Ap		son for Issue:		
1.0 26-04-2016				acceptance		
2.0 26-05-2016			For	acceptance	_	
Stakeholder submission requ		LO Dther:	e of submission: For no objecti For informatio	m 🗍	x	
This document has been revie transmission to the above stal	NR DLR DLR by the following ind keholder for the above s	LO Other: dividual for coordination, com tated purpose.	For information	on 🗍	eptable for	
This document has been revie transmission to the above stal Sign:	NR DLR Here following ind keholder for the above st	LO Other: dividual for coordination, com tated purpose. Name:	For information	on	eptable for	
This document has been revie transmission to the above stal	NR DLR Here following ind keholder for the above st	LO Other: dividual for coordination, com tated purpose. Name:	For information	on 🗍	aptable for	
This document has been revie transmission to the above stat Sign: Sign:	NR DLR DLR Rollowing ind weed by the following ind keholder for the above s Role:	LO Other: dividual for coordination, com tated purpose. Name:	For information	on	eptable for	
This document has been revie transmission to the above stal Sign:	NR DLR DLR Rollowing ind weed by the following ind keholder for the above s Role:	LO Other: dividual for coordination, com tated purpose. Name:	For information	on	Acceptance	
This document has been revie transmission to the above stal Sign: Sign: Review by Stakeholder (	NR DLR Control NR NR DLR NR DLR NR NR DLR NR DLR NR DIR NR	LO Other: dividual for coordination, compated purpose. Name:	For information pliance, integration and accepta Date: Date:	on		
This document has been revie transmission to the above stal Sign: Sign: Review by Stakeholder (	NR DLR Control NR NR DLR NR DLR NR NR DLR NR DLR NR DIR NR	LO Other: dividual for coordination, compated purpose. Name:	For information pliance, integration and accepta Date: Date:	on		
This document has been revie transmission to the above stal Sign: Sign: Review by Stakeholder (	NR DLR Control NR NR DLR NR DLR NR NR DLR NR DLR NR DIR NR	LO Other: dividual for coordination, compated purpose. Name:	For information pliance, integration and accepta Date: Date:	on		
This document has been revie transmission to the above stal Sign: Sign: Review by Stakeholder (	NR DLR Control NR NR DLR NR DLR NR NR DLR NR DLR NR DIR NR	LO Other: dividual for coordination, com lated purpose. Name: Name: Name	For information pliance, integration and accepta Date: Date:	on		
This document has been revie transmission to the above stal Sign: Sign: Review by Stakeholder (	NR DLR DLR builder for the above states of the following indexember of the above states of the above state	LO Other: dividual for coordination, com tated purpose. Name: Name: Name	For information pliance, integration and accepta Date: Date: Signature	on		
This document has been revie transmission to the above stat Sign:	NR DLR DLR Control DLR DLR DLR Control DLR	LO Other: dividual for coordination, com tated purpose. Name: Name: Name	For information pliance, integration and accepta	on		
This document has been revie transmission to the above stat Sign:	NR DLR DLR builder for the above states of the following indexember of the above states of the above state	LO Other: dividual for coordination, com tated purpose. Name: Name: Name	For information pliance, integration and accepta	on		
This document has been revie transmission to the above stat Sign:	NR DLR DLR Control DLR DLR DLR Control DLR	LO Other: dividual for coordination, com tated purpose. Name: Name: Name	For information pliance, integration and accepta	on		
This document has been revie transmission to the above stat Sign:	NR DLR DLR Control DLR DLR DLR Control DLR	LO Other: dividual for coordination, com tated purpose. Name: Name: Name	For information pliance, integration and accepta	on		
This document has been revie transmission to the above stat Sign:	NR DLR DLR Control DLR DLR DLR Control DLR	LO Other: dividual for coordination, com tated purpose. Name: Name: Name	For information pliance, integration and accepta	on		

This document contains proprietary information. No part of this document may be reproduced without prior written consent from the chief executive of Crossnell Ltd.

Document uncontrolled once printed. All controlled documents are saved on the CRL Document System

Crossral Limited

-

SF-DEC-0001\_03 Decal Template (DT Dacal Template: CRL1-XRL-Z-ZTM-CR001-50038 Rev 2 0)



## Contents

Α.	INTF	RODUCTION 3
в.	INST	RUMENTS 3
	8.1 8.2	Description of the Instruments3Location of the Instruments4
с.	MO	/EMENTS 4
C	<b>.1</b> C.1	MOVEMENTS RESULTING FROM CONSTRUCTION ACTIVITIES 4   .1 Relevant Crossrail (BFK) Works 4
	C.1	.2 Resulting Movements 4
C	;.2 ;.3 ;.4	TRIGGER BREACHES5SIGNIFICANT ISSUES WITH THE INSTRUMENTATION5RESIDUAL RISKS5
D.	CON	CLUSIONS 5
APP	ENDI	KA: DRAWINGS.
APP	ENDI	K B: GRAPHS.
		C: GLOSSARY.



# A. INTRODUCTION

In line with the C122 – M&W Specification KX10 – Instrumentation & Monitoring C122-OVE-Z4-RSP-CR001-00007, this Close-Out Report aims to address the following points in relation to the instrumentation defined in Section 2.

Identify movements observed by the relevant instruments;

Relate these movements to construction activities, where applicable;

Identify trigger breaches that may have occurred;

Demonstrate that the rate of change of the data is either in line with the required rate or such that residual risks are minimal;

Identify any such residual risks should there be considered to be any.

Based on the above points, this close out reports will provide justification for the decommissioning of the instruments.

## **B. INSTRUMENTS**

### **B.1** Description of the Instruments

This Close-Out Report relates the In-ground Monitoring Section F, consisting of 1No Extensometer located in St John St. See table 1 below with details.

Instrument	Depth (m)	Easting (m)	Northing (m)	Elevation (mATD)	Description
C435-XR17000	7, 13, 17, and 21m	82150.0488	36552.0820	115.3088	Manual extensometer

Table 1: Details of the device installed on Section F.

The extensometer installed on the Section E is shown in the following documents:

Drawings:

- C122-OVE-C2-DDA-CR001\_Z-31531. Asses Protection I&M Ground surface and In-ground
- C435-BFK-C2-DWG-M123-50042. In ground devices installed for Farringdon Station.

Installation Reports:

 C435-BFK-C2-RGN-M123-50930. Installation Report- In ground monitoring- Extensioneter XR17000.



## **B.2** Location of the Instruments

In ground device associated with Section F is located on the plan below highlighted in yellow.




Figure 1 – Plan showing the Location for the device on Section F.

## C. MOVEMENTS

### C.1 Movements Resulting from Construction Activities

### C.1.1 Relevant Crossrail (BFK) Works

The construction activities affecting this instrument are outlined in the table below.

Activity	Start Date	End Date
EB TBM passage	14/01/2014	19/01/2014

Table 2 – Construction Activities associated to Section F

### **C.1.2 Resulting Movements**

The monitoring data for the extensometer is shown in Appendix B.

- TAM's drilling from Moorgate Shaft 1 caused 2mm maximum of settlement captured on the deeper anchor on 24-07-2013.
- Compensation grouting caused 2-3mm of heave on 06-11-2013.
- EB TBM caused maximum 6-7mm of settlement from 14-01-2014 to 19-01-2014.
- Residual settlement caused 2mm of settlement.
- Maximum settlement captured by the extensometer -12mm



## C.2 Trigger Breaches

The Instrumentation and Monitoring Plan: Farringdon Station Ground Movement and Asset Protection C122-OVE-C2-RGN-M123-50013 outlines the triggers associated with the device. No triggers have been defined for the instrument included in this report.

## C.3 Significant Issues with the Instrumentation

The manhole where the extensioneter was installed was covered by asphalt during the street works carried out on St John St. The asphalt resurfacing damaged the extensioneter and was therefore not possible to take further readings. Therefore PTE excavation was not captured. The works carried out on St John St was on August 2014.

## C.4 Residual Risks

No risks remain.

# **D.** CONCLUSIONS

No triggers breached, monitoring stable. No residual risks remain. Long term monitoring to be completed by Crossrail.

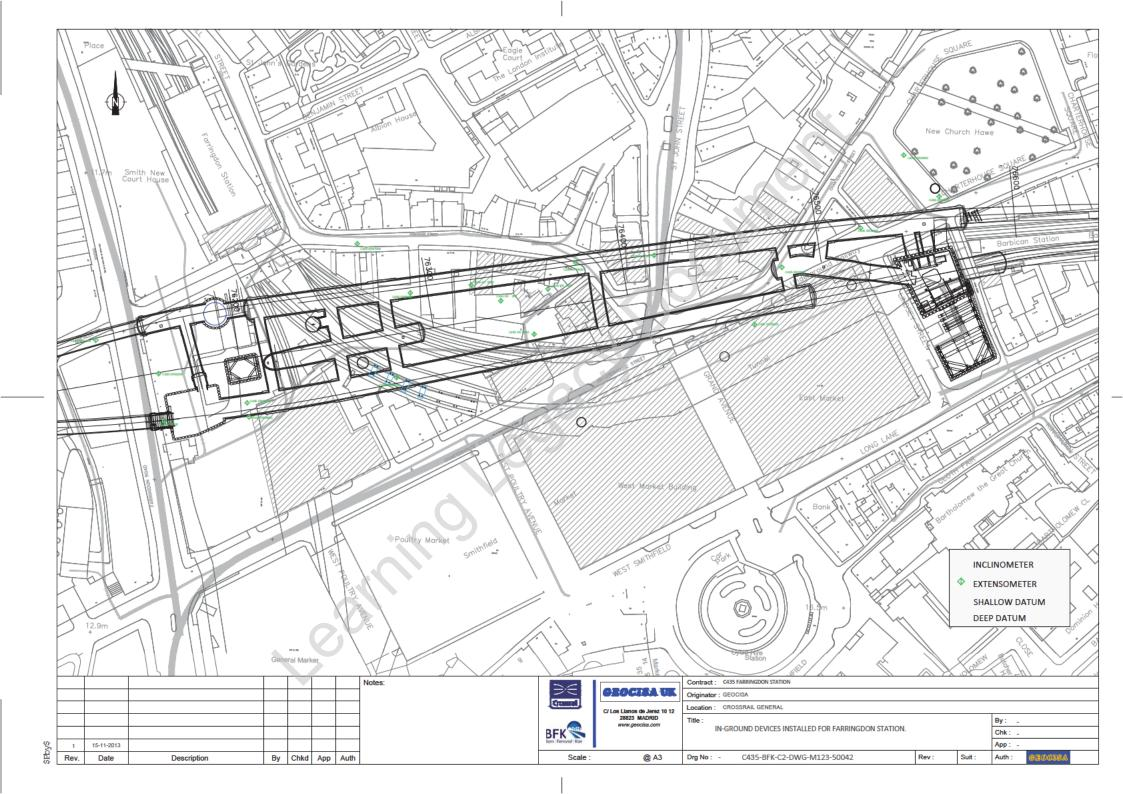
As per C435-PMI-00549 the Long Term Monitoring has been ceased in this area and subsequently all monitoring associated is no longer undertaken by BFK. The last measurement carried out for these devices on 08-08-2014.

5



#### APPENDIX A: DRAWINGS

hinglegacybooumen





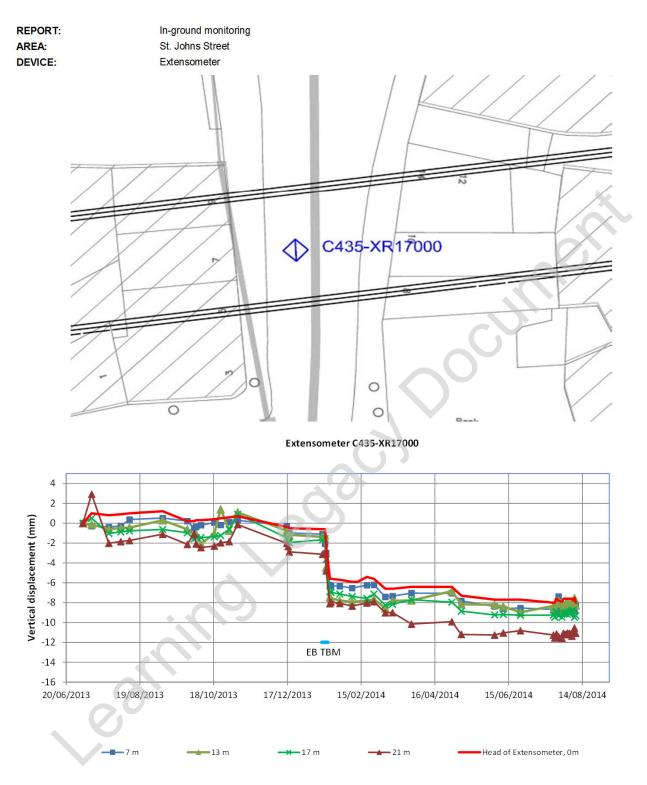
hinglegacybourner

#### APPENDIX B: GRAPHS









REMARKS:

08-08-14 Extensometer has been covered by asphalte due street works carried out on St John St.



0

#### APPENDIX C: GLOSSARY

- ATS
- ETH
- WB
- TBM
- EB
- PTW
- PTE
- CP
- CH
- VA
- STE
- STW
- RTE
- ES
- TAM

Westbound.

Automatic Total Station.

Tunnel Boring Machine.

Eastern Ticket Hall.

- Eastbound.
- Platform Tunnel West.
- Platform Tunnel East.
- Cross passages.
- Concourse Hall.
- Ventilation Adit.
- Stub Tunnel East.
- Stub Tunnel West.
- Running Tunnel East.
- Escalator Shaft.
- Tube a Manchette.